A CORUÑA WATERFRONT TRANSFORMATION IN THE MARINA AND PARROTE QUAYS AREA, SPAIN (K188)








constituted one of the main roads to access the densely populated neighbourhoods of Ciudad Vieja, Pescadería and Monte Alto. Pedestrian areas lacked urban quality, and shared the same space with cars and parking areas.

INTERVENTION

The intervention was aimed at the transformation of the area, with urban mobility as the key aspect. Therefore, above-ground traffic planning was essential, so that larger pedestrian areas could be made available to citizens, giving them a higher profile.




ASSESSMENT This intervention allowed for an ambitious regeneration of the waterfront, a 55,000 sq. m. site, generating a new urban space,

functional and versatile.




EVOLUTION OF THE AREA











PRIOR STATE

In the early 21st century, Marina Quay area was characterized by a high traffic volume, with approximately 30,000 vehicles per day, since it



This intervention has preserved the original configuration of the Marina and Parrote Quays. Evidence can be found in the enhancement of the value of Parrote historical structures, which have become perfectly integrated into their new surroundings.







2016



